ECONOMIC DEVELOPMENT OCTOBER 22, 2019



COMPREHENSIVE PLAN 2030



MARK R. JOHNSON Mayor


COMPREHENSIVE PLAN 2030











COMPREHENSIVE PLAN 2030

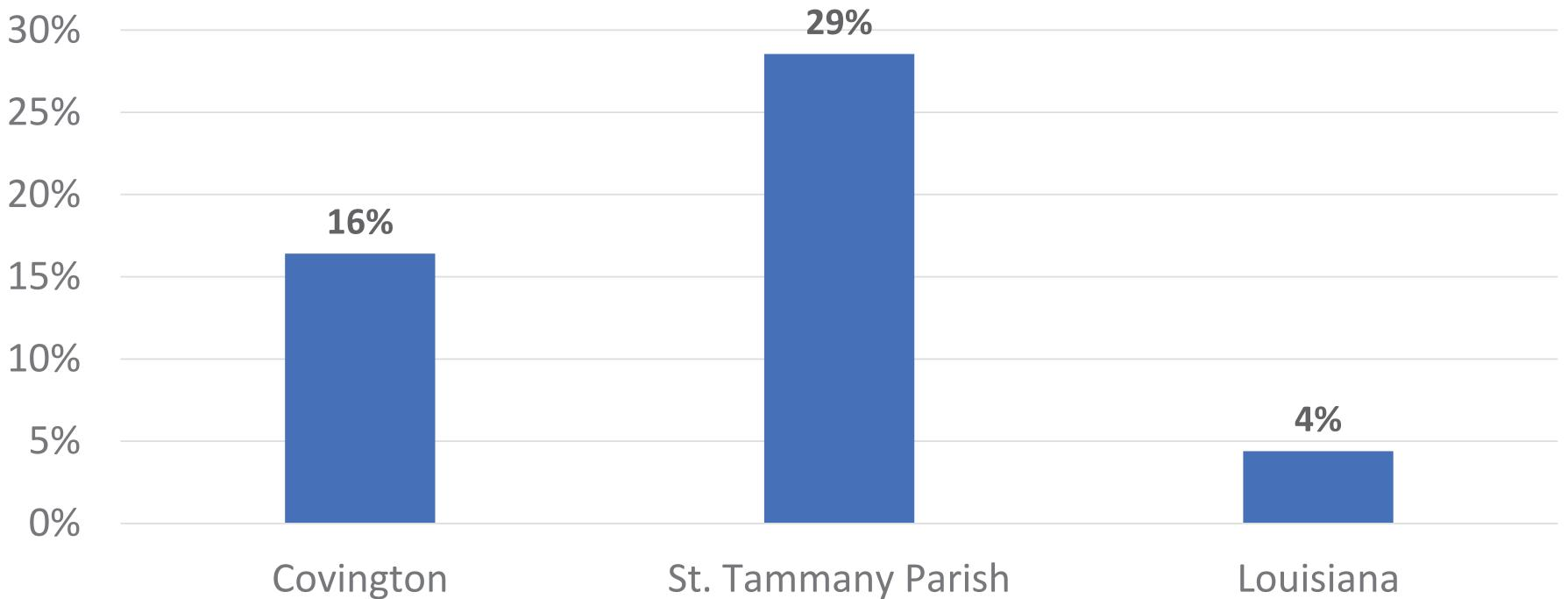


PLANNING ELEMENTS

- Land Use
- Transportation & Infrastructure
- Community Character & Urban Design
- Historic Preservation
- Housing & Neighborhoods
- Economic Development
- Environmental Quality, Sustainability, & Hazard Mitigation
- Parks, Recreation, & Open Space
- Place Making, Art, & Culture
- Healthy Communities
- Key Public Investments, Community Facilities, & Capital Improvements



DEMOGRAPHIC PROFILE Population Change 2010-2017

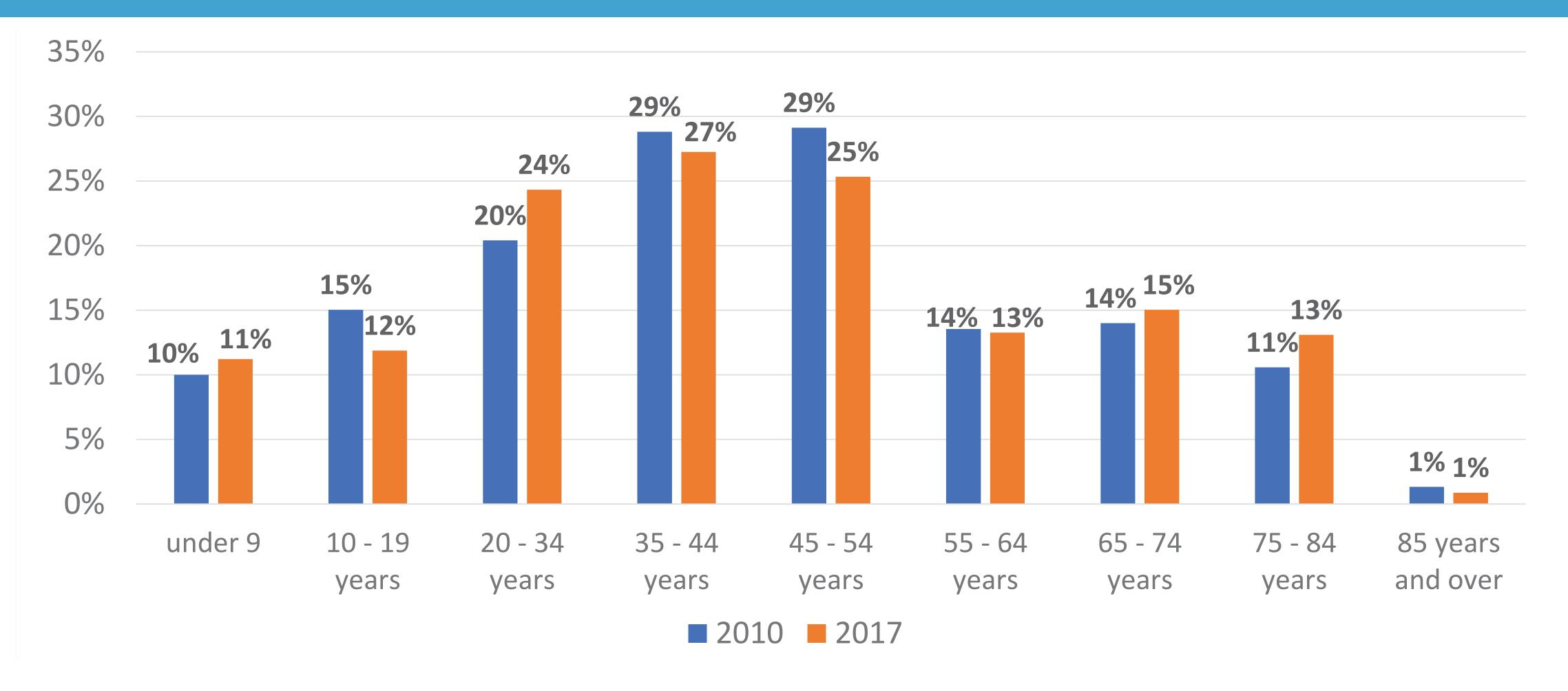


St. Tammany Parish

Source: U.S. Census Bureau, 2006-2010 and 2013-2017 American Community Survey 5-Year Estimates



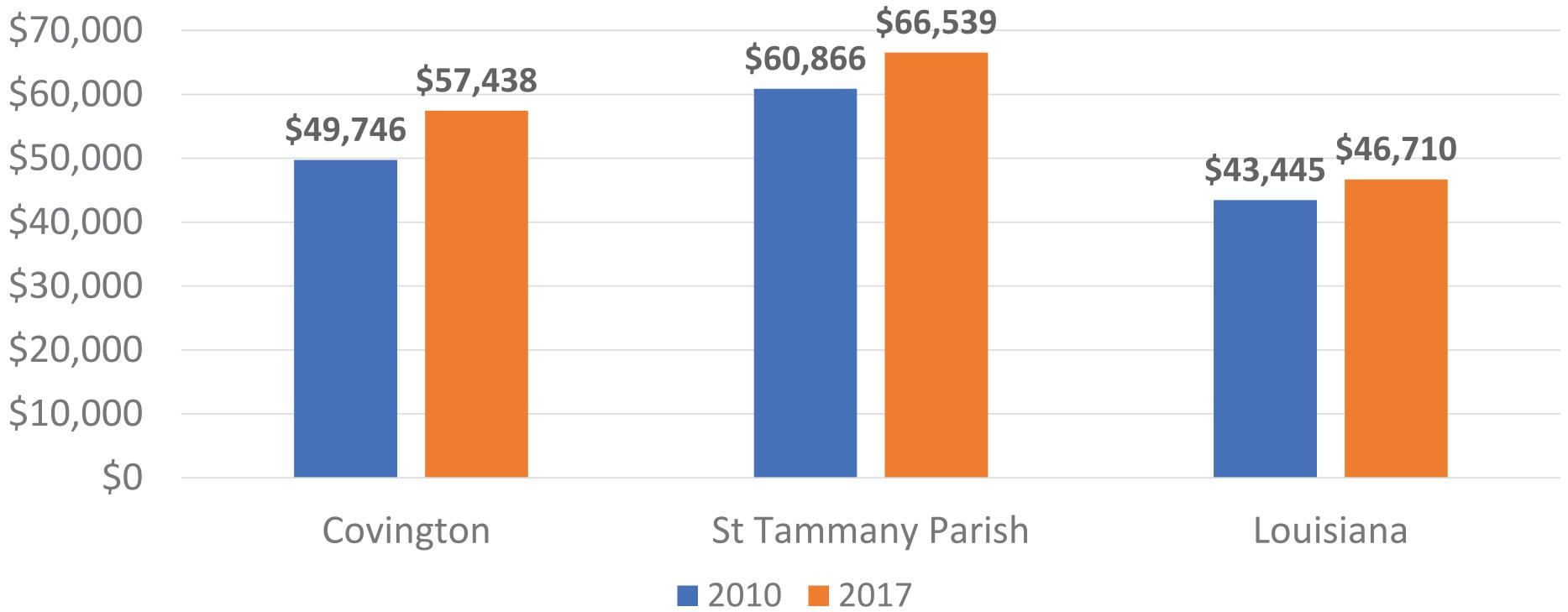
DEMOGRAPHIC PROFILE Age Distribution



Source: U.S. Census Bureau, 2006-2010 and 2013-2017 American Community Survey 5-Year Estimates



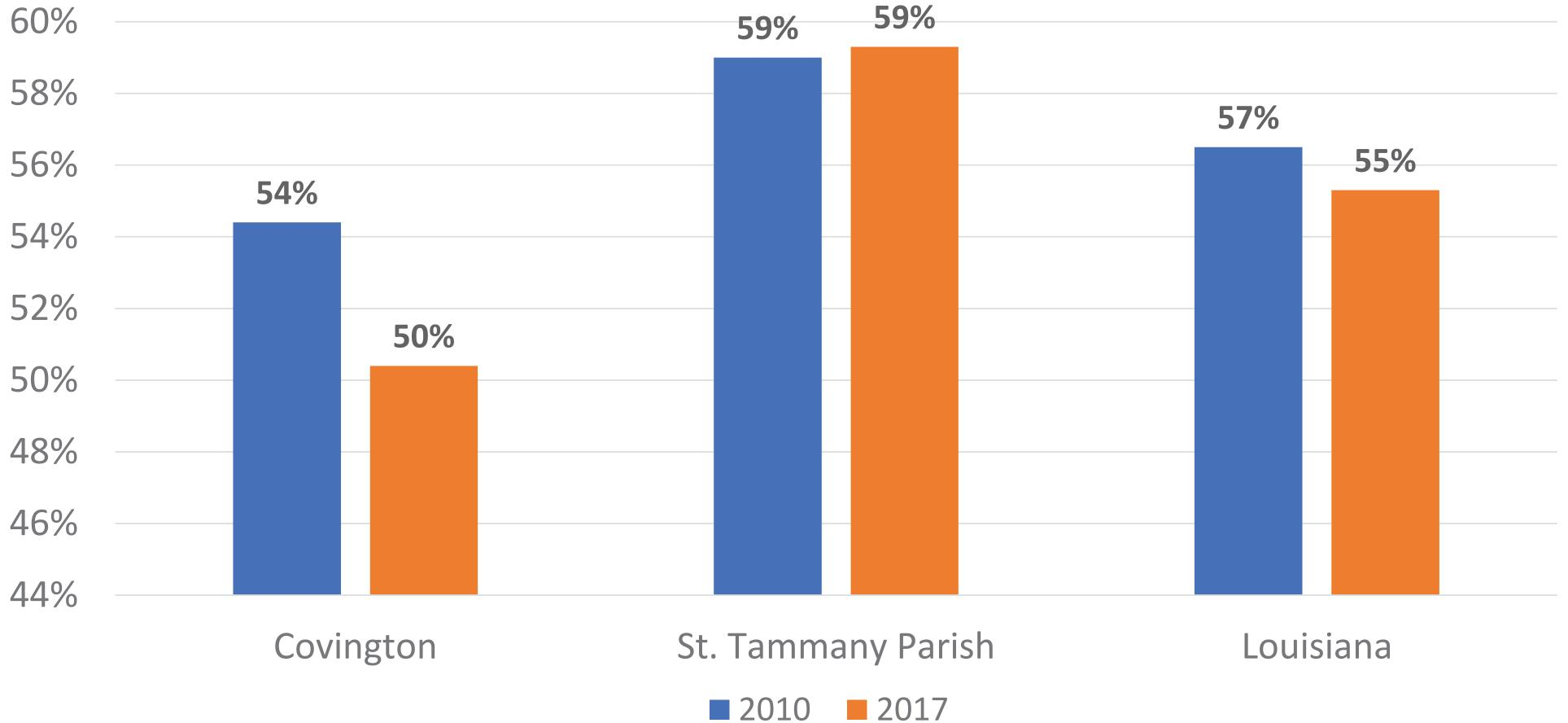
DEMOGRAPHIC PROFILE Median Household Income



Source: U.S. Census Bureau, 2006-2010 and 2013-2017 American Community Survey 5-Year Estimates



ECONOMIC PROFILE Labor Force Participation

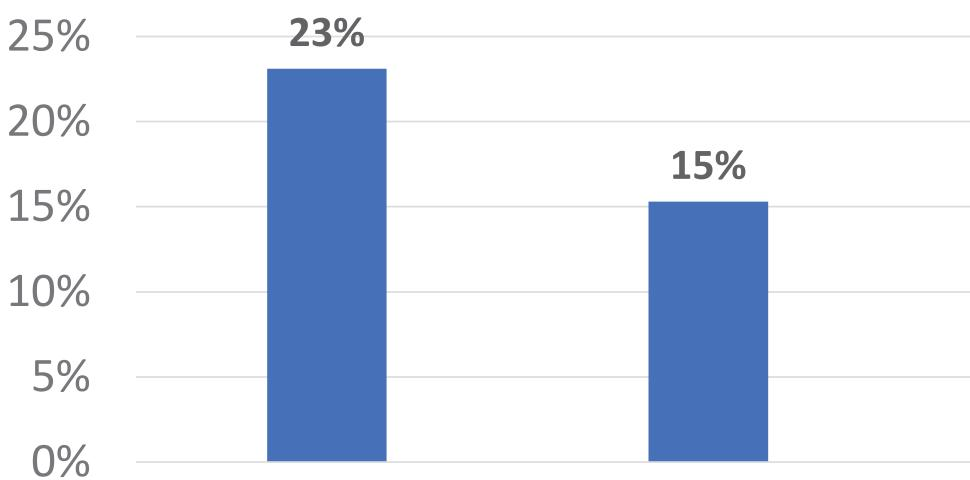


2017

Source: U.S. Census Bureau, 2013-2017 American Community Survey 5-Year Estimates



ECONOMIC PROFILE Employment by Industry



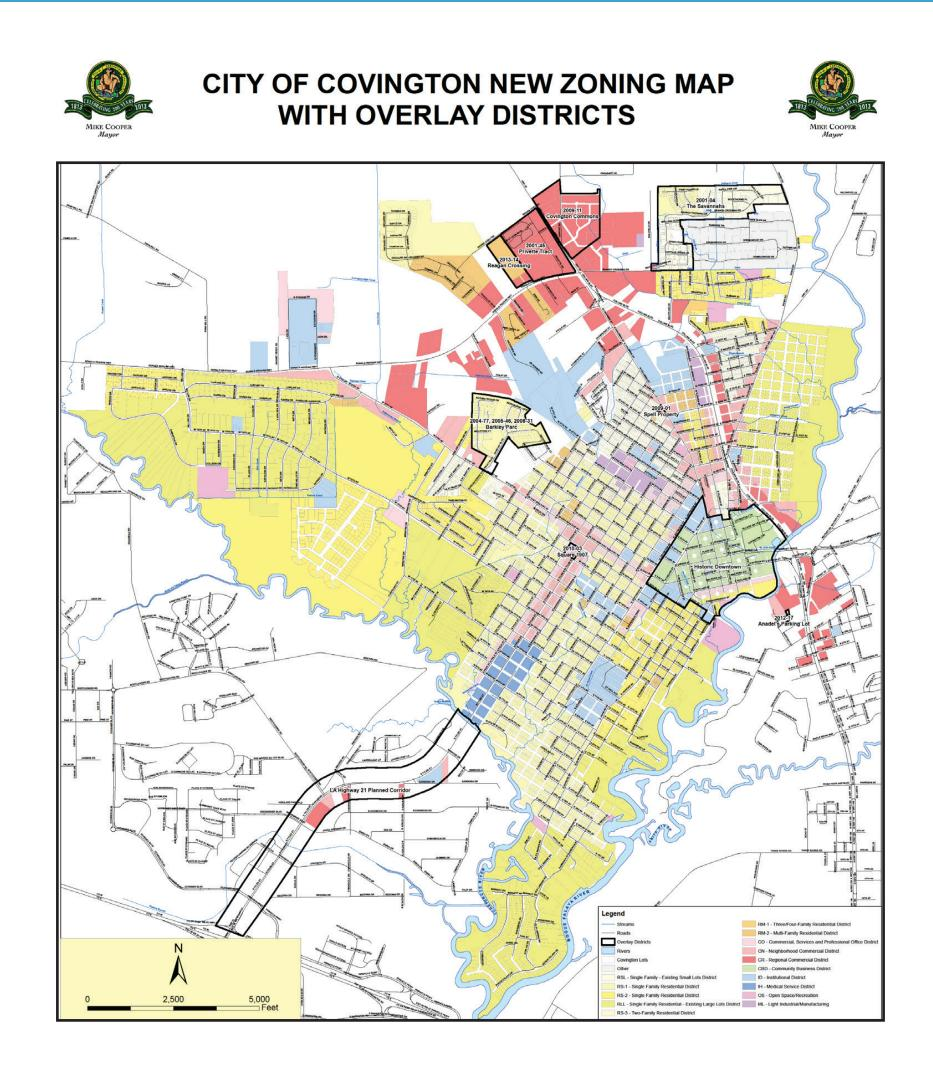
Educational services, and health care and social assistance Arts, entertainment, and recreation, and accommodation and food services


Source: U.S. Census Bureau, 2013-2017 American Community Survey 5-Year Estimates

12%	10%	9%
Retail trade	Professional, scientific, and management, and administrative and waste management services	



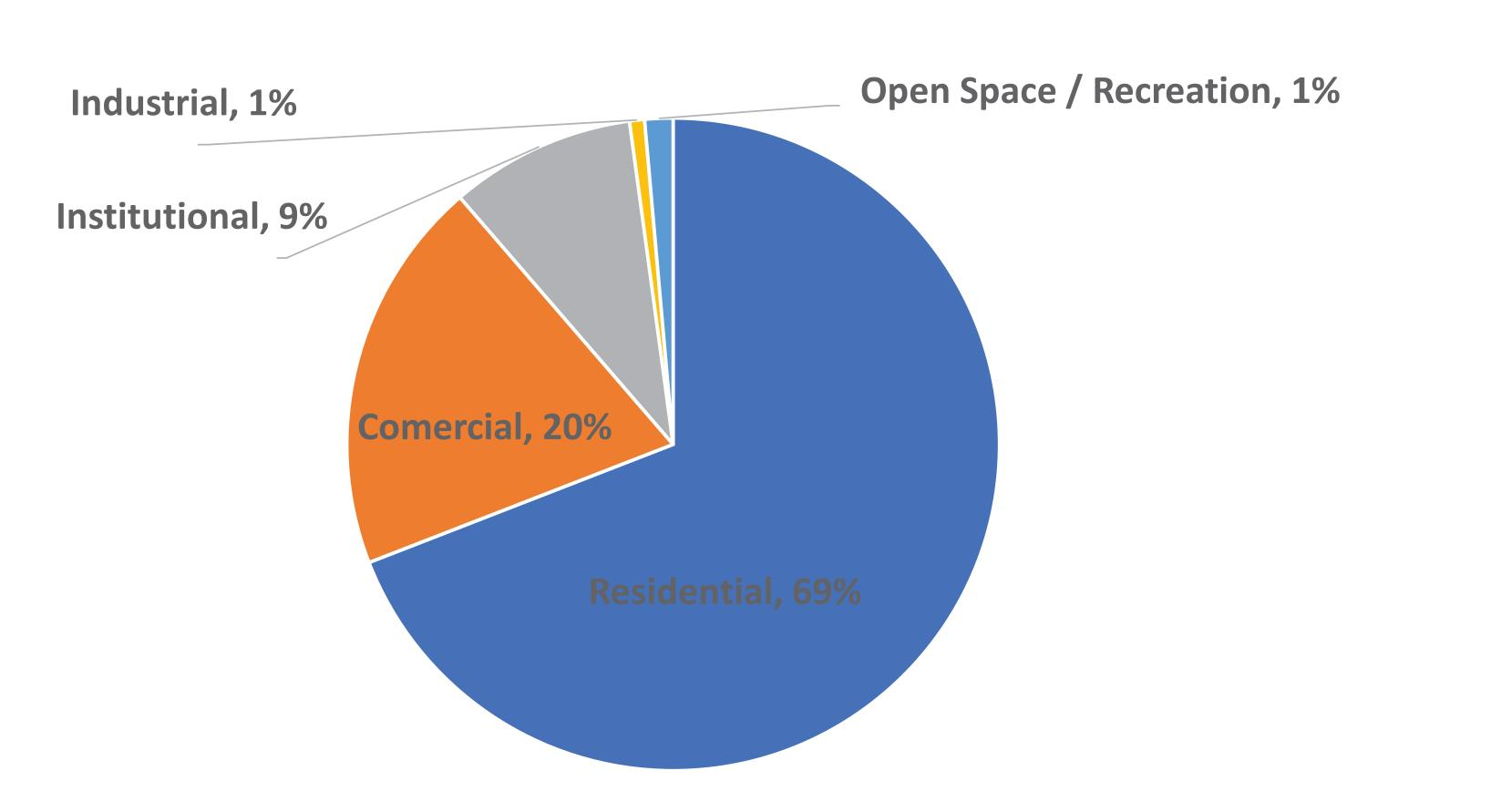
ECONOMIC PROFILE Land Use





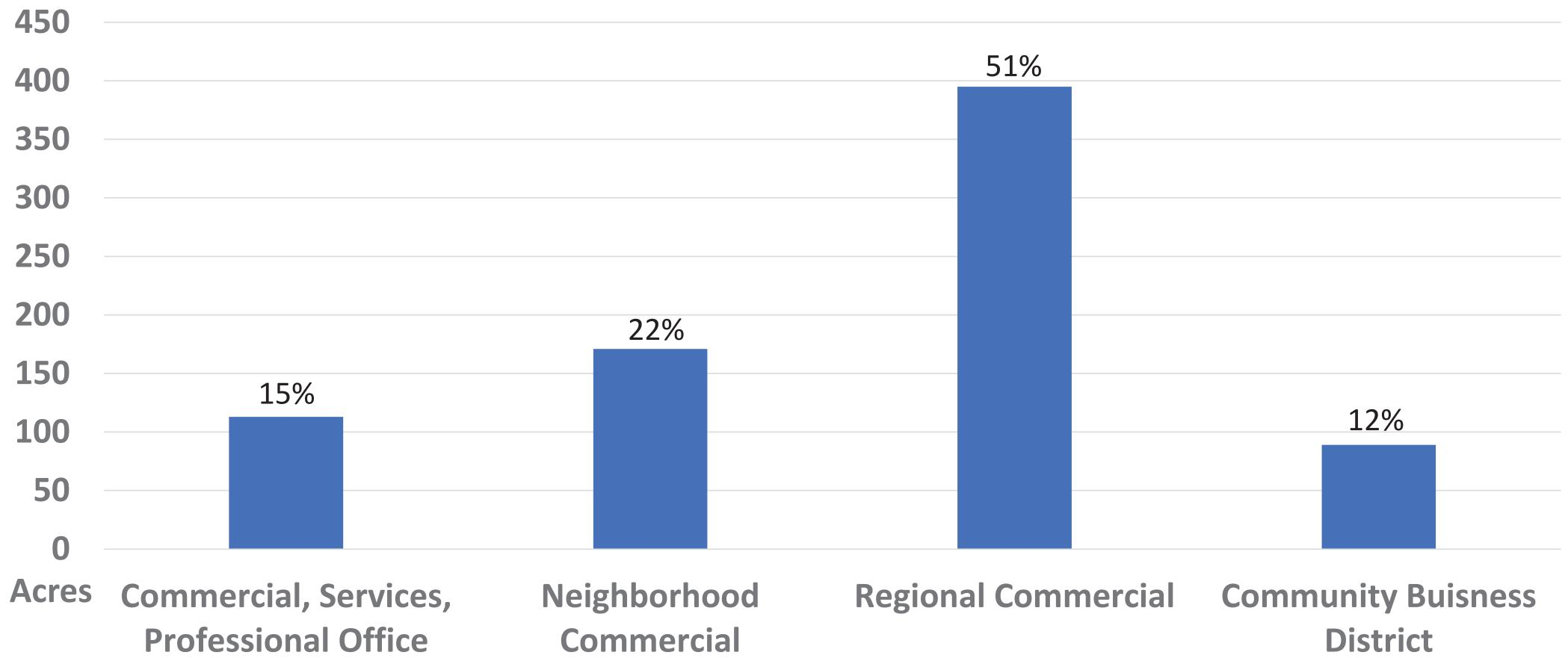


ECONOMIC PROFILE Land Use






ECONOMIC PROFILE Commercial Land Use











PROJECT WEBSITE

www.CovingtonPlan2030.com

PROJECT EMAIL ADDRESS

info@covingtonplan2030.com

INSTAGRAM/FACEBOOK

@CovingtonPlan2030